7. Highways and Transport

The following representatives will be in attendance to give a presentation on their area of expertise in relation to highways and transport.

- Parvis Khansari, Associate Director Highways and Transport
- Martin Rose, Principle Traffic Engineer and CATG member
- Philip Whitehead, Portfolio holder Highways contract

A short Voxpops DVD will be shown

• Claire Walker, Colerne Parish Council

There will be an opportunity for questions at the end of the presentations.





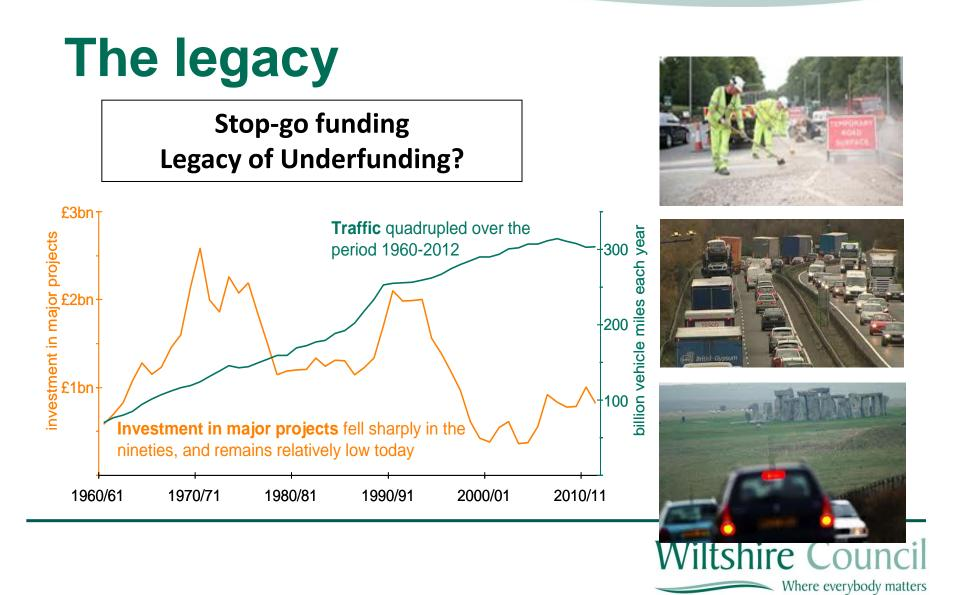
Parvis Khansari Associate Director Highways & Transport 6th January 2014



Maintenance of National Roads Network

- UK has a road based economy
- Legacy of underinvestment in recent decades with £10bn backlog of maintenance
- Ranked 24th in the world for quality of roads.





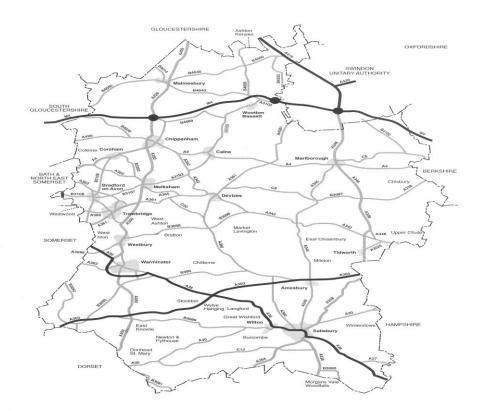
Wiltshire's Highways Assets

- Roads
- 4,400km (2,735miles)
- Bridges 981
- Footways
 3.9 million sq m

150

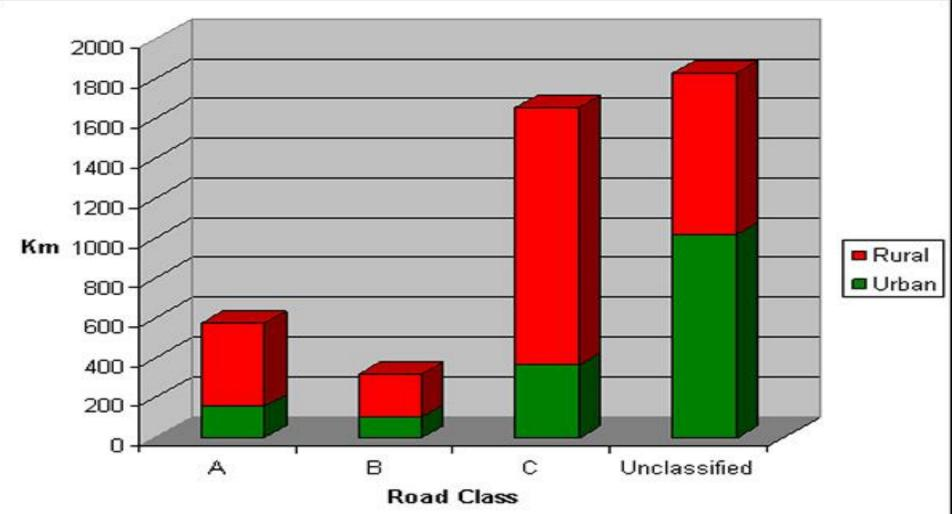
- Street Lights 38,000
- Traffic Signals
- Road Signs 37,000
- Road Gullies 73,000

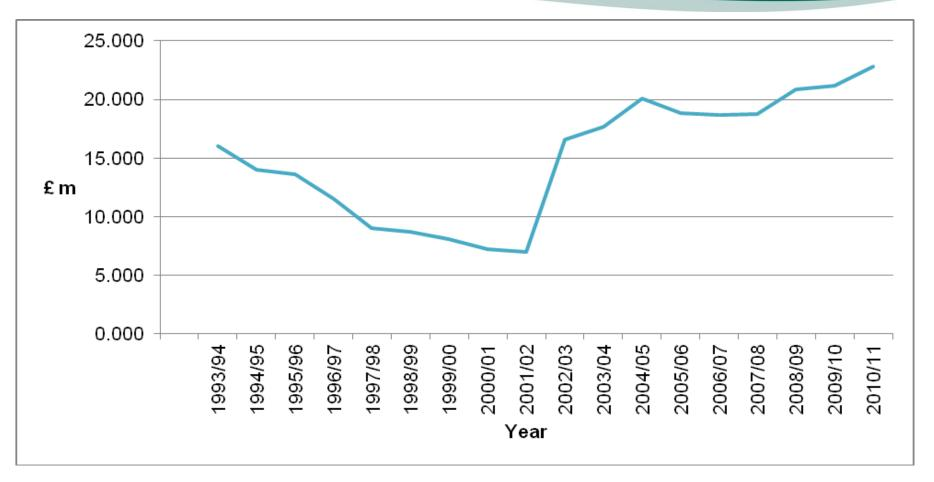
Asset Value £4.5 bn





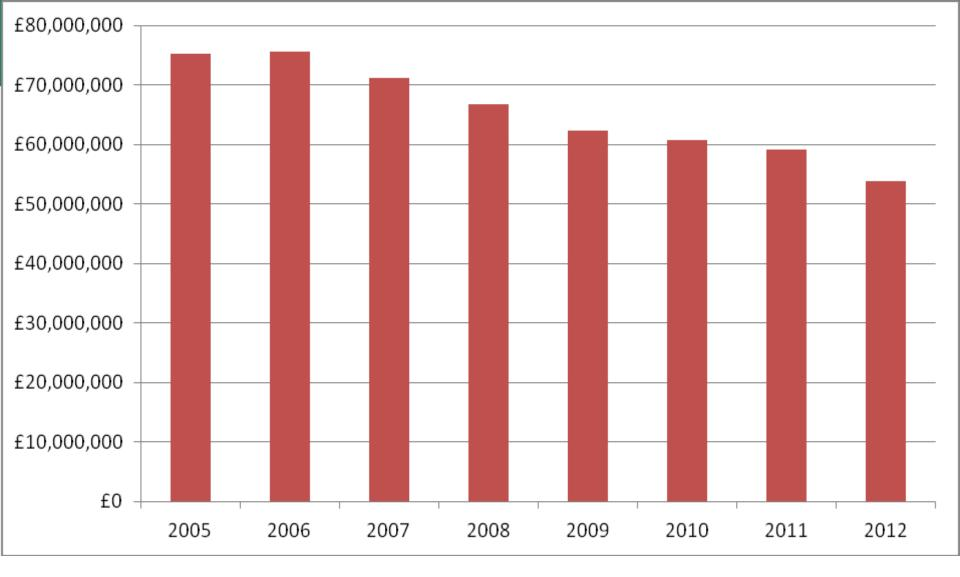
Total Wiltshire Roads





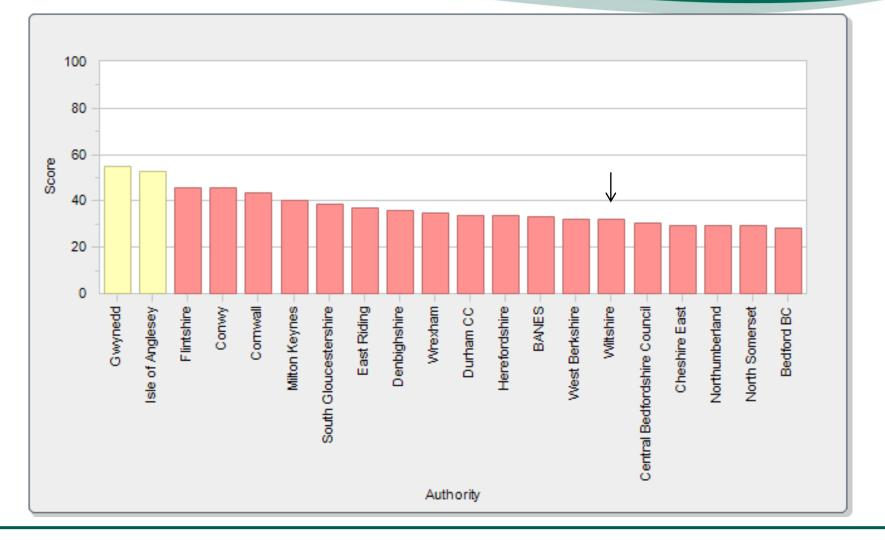
Highways Expenditure in Wiltshire 1993 - 2011



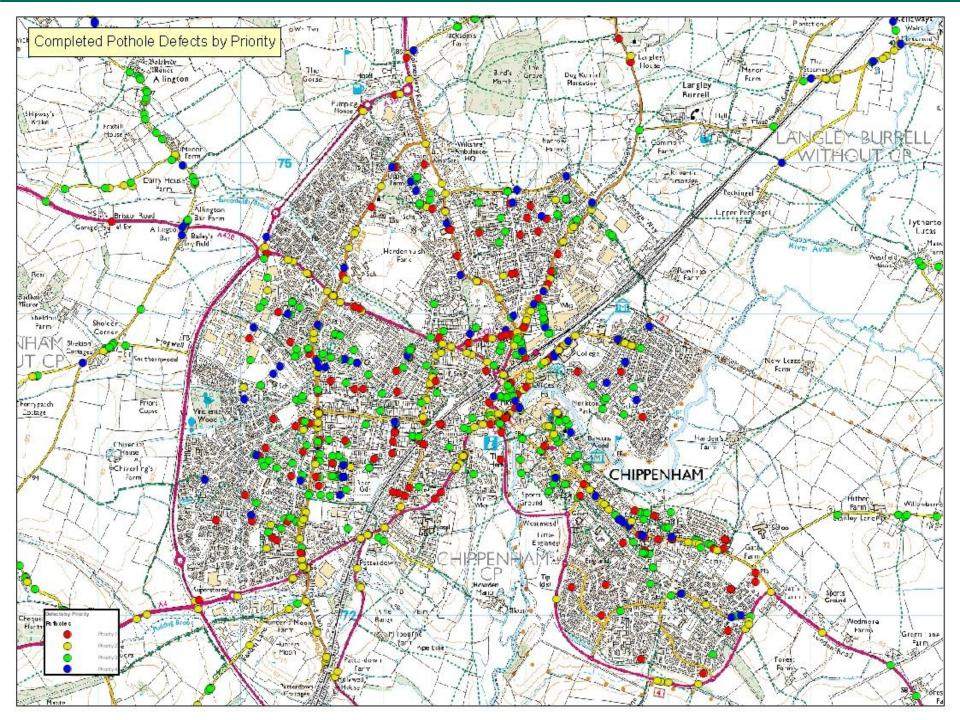


Roads Maintenance Backlog in Wiltshire









Technical Surveys

Types and frequency of surveys undertaken:-

- SCRIM 100% A, B, and some C and UC (Group 1 roads that are suitable for survey) approx 1010 kms
- Scanner 50% A roads per annum in both directions 100% B roads per annum in one direction 50% C roads per annum in one direction
- CVI 25 % UC roads per annum
- Deflectograph approx 20% of A roads per annum in both directions

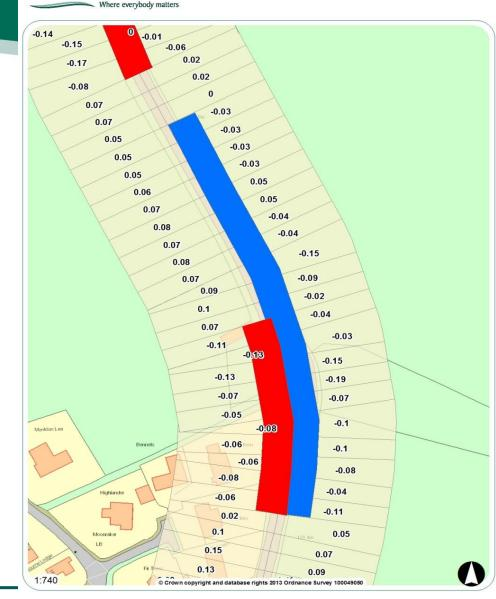


SCRIM Scheme Generation

- Computer software is used to identify sufficient lengths for treatment.
- The identified programme of maintenance is checked against local knowledge within Area Officer.

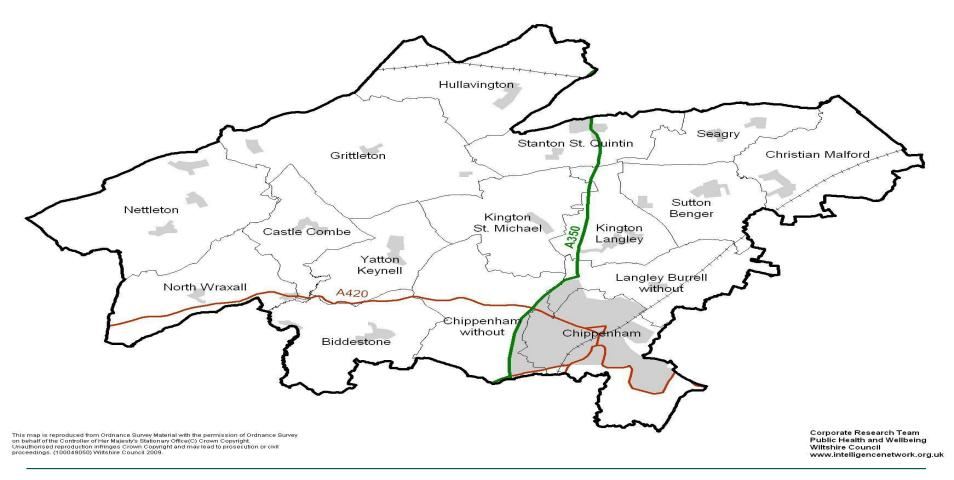
Wiltshire Council

SCRIM Scheme Generation





Chippenham Area Board





Chippenham Area Board – Length of roads by Classification

Road type	Urban (km)	Rural (km)
Principal roads		
Class 1 (A)	6.60	31.35
Sub total	6.60	31.35
Non principal roads		
Class 2 (B)	13.91	15.33
Class 3 (C)	25.83	123.70
Class 4 (UC)	110.03	52.32
Sub total	149.77	191.35
Total	156.37	222.70



Chippenham Area Board – Length of roads by Group

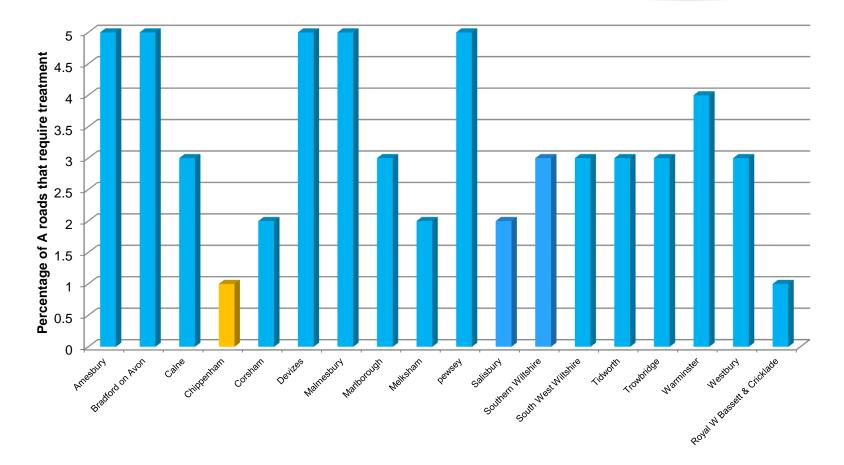
Road group	Urban roads (km)	Rural roads (km)
Group 1	28.16	48.91
Group 2	21.66	119.47
Group 3	106.55	54.32
Total	156.37	222.70



Wiltshire Council

Where everybody matters



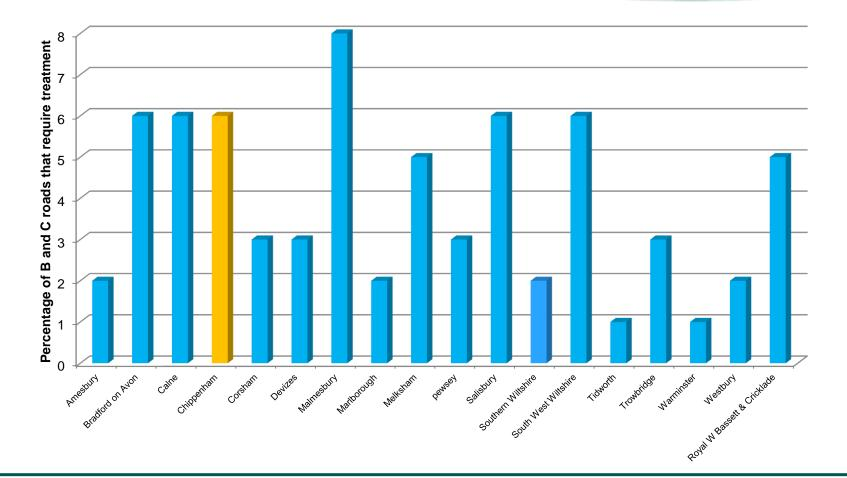




Wiltshire Council

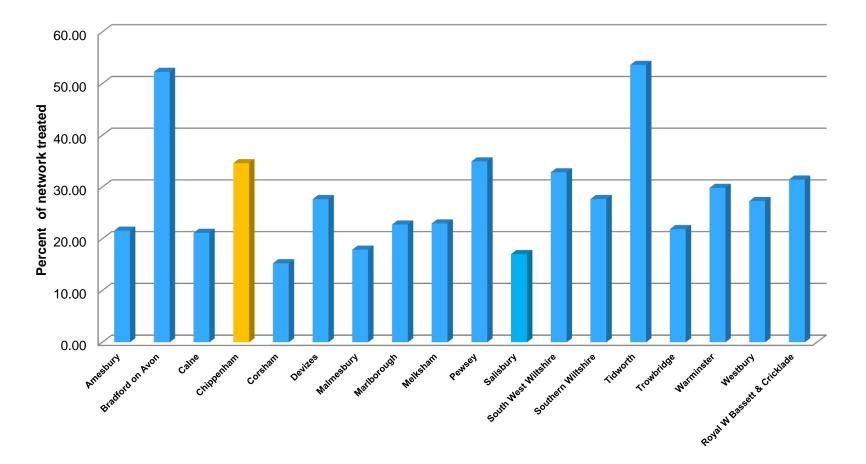
Where everybody matters

Condition of B & C Roads by Area Board





Area Boards – Percent of network treated in last 5 years





Maintenance Schemes 13/14

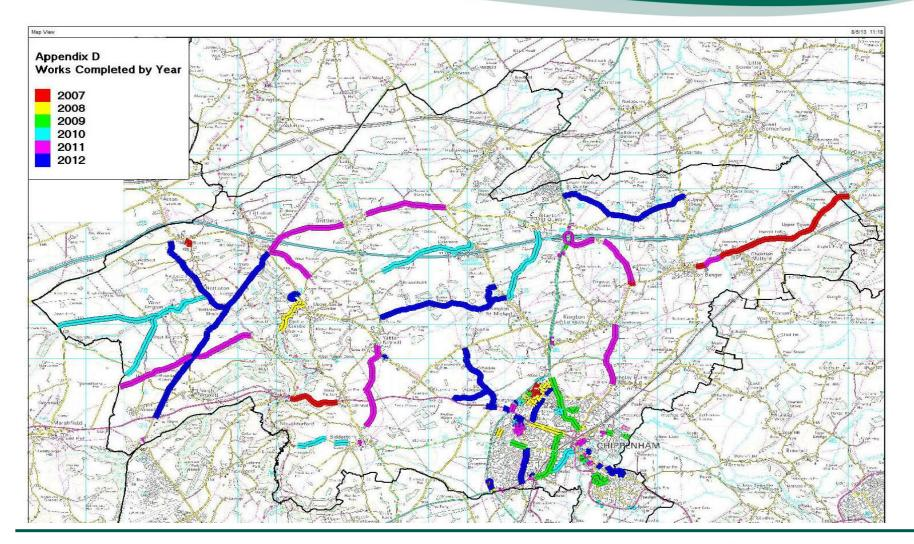
- Slaughterford C179 Thickwood Lane to Weavern Lane Carriageway Repairs
- Sutton Benger B4069 High Street Micro Asphalt
- Christian Malford B4069 Main Road Micro Asphalt
- Chippenham B4069 Langley Road Resurfacing
- Sutton Benger Westlake Place Estate Resurfacing
- Chippenham A350 Bumpers Farm Roundabout Retexturing
- Chippenham A350 Chippenham (Morrisons) Retexturing
- Chippenham A350 Brook Roundabout Retexturing
- Chippenham A350 Malmesbury Road Roundabout North to Start Dual – Skid Resistance Improvements



Maintenance Schemes 13/14

- North Wraxall A40 County Boundary (Star Farm) to C71 The Shoe Crossroads – Skid Resistance Improvements
- Chippenham A420 End of Dual Carriageway to C180 (Allington Crossroads) – Skid Resistance Improvements
- Chippenham A4 Pewsham Skid Resistance Improvements
- Sutton Benger B4069 Draycot to Dauntsey Lock Surface Dressing
- Christian Malford B4069 East of Christian Malford Treatment to be confirmed
- Christian Malford B4069 Northeast of Christian Malford Treatment to be confirmed.







Potential Sites for Treatment 2014/15

- U/C Parklands, Hullavington
- U/C Nettleton Loop
- U/C Ford to Biddestone
- U/C Chippenham A3350 Dual Slip Road to Plough
- U/C Biddestone, Weavern Lane
- U/C Chippenham, Lords Mead
- U/C Jacksons Lane
- C367 Station Hill / Cocklebury

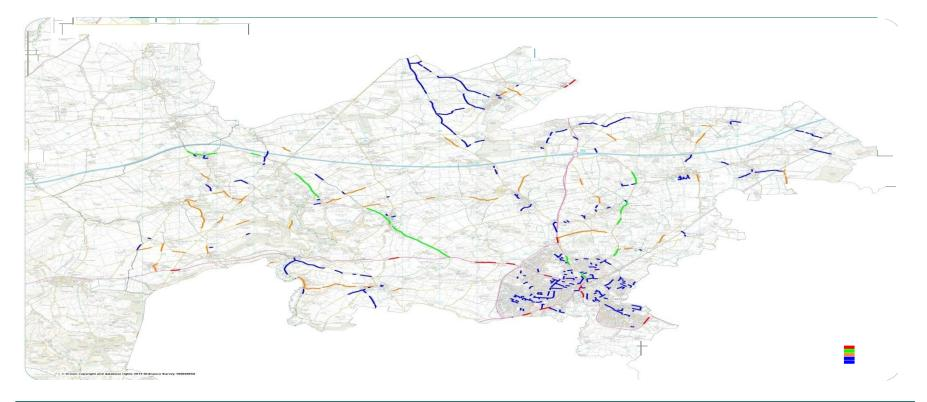


Potential Sites for Treatment 2014/15

- A420 Bristol Road, Bumpers Farm Roundabout, Chippenham
- B4122, Junction 17 MJ4
- C86, Yatton Road, Biddestone
- C86 Biddestone Road, Biddestone
- B4039 Horsedown, near Littleton Drew



Potential Future Road Maintenance Sites 2014 - 2020





A350 Dualling North of Chippenham

In early 2013 a funding application was submitted to the Department for Transport (DfT) within the Local Pinch Point Fund (LPPF).

Work to improve traffic flow is due to start in early 2014 with major work by utility companies to divert their services, followed by the main dualling work by the council.

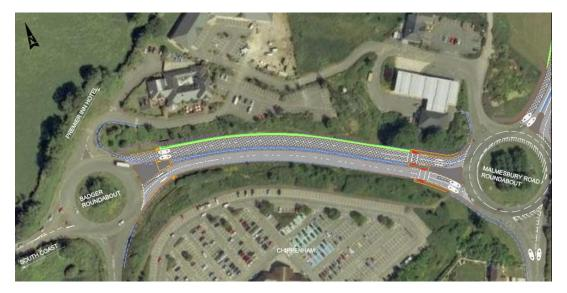
The improvement to the A350 at Chippenham will see:

•The dualling of the A350 in both directions on Malmesbury Road to the roundabout

•Improvements to the Malmesbury Road Roundabout

•The dualling of the A350 West Cepen Way in both directions between Malmesbury Road and the Badger Roundabouts

•Small alterations to the Badger Roundabout





A350 Dualling North of Chippenham

During construction a 30mph limit will be in place to ensure the safety of the site staff, and will allow us to keep the road open to two-way traffic throughout.

There will be a series of overnight closures to allow specific items of work to be carried out safely.

The budget for the project is $\pounds 2.722m$, with a contribution of $\pounds 1.905m$ from the DfT and hopes to deliver the benefit of less congestion and greater journey time certainty and saving in journey time of one and a half minutes cuts from the average journey and an estimated annual gross value for Gross Added Value to local economy of $\pounds 5.9$ million through the creation of additional jobs.







Wiltshire Council

Where everybody matters



Bill Parks

Service Head Local Highways and Streetscene North



Service Provision

Pre June 2013

Client

- WC Highways
- WC Streetscene

Operations

- WC 'In House'
- Ringway
- English Landscapes
- BBLP (Street Lighting)

Post June 2013

Client

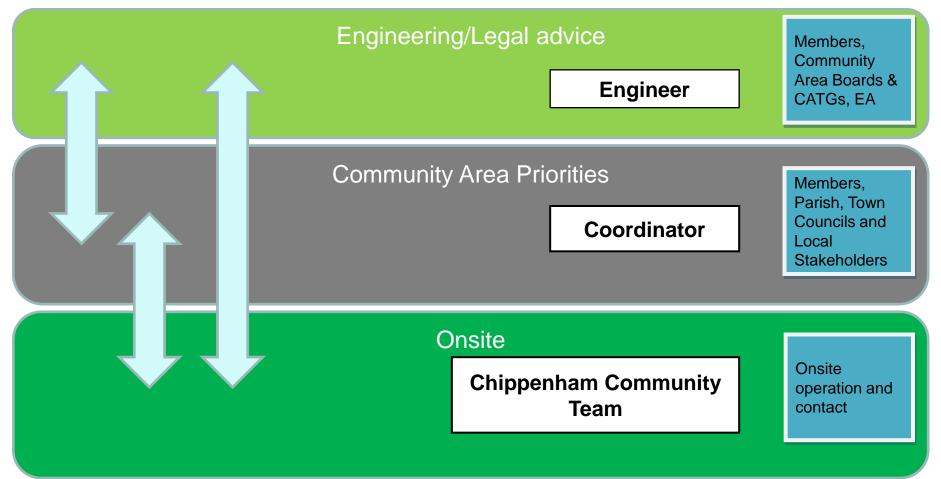
 WC Highways & Streetscene

Operations

• BBLP



New Structure



Where everybody matters

Key Staff





Chris Clark Western Area Manager



Richard Dobson Chippenham Area Coordinator



How to contact us

- To report Local Highways and Streetscene Service issues 0300 456 0105
- My Wiltshire online <u>www.wiltshire.gov.uk/parkingtransportandstreets/roadshighwaysstreetcare</u>
- Download the App

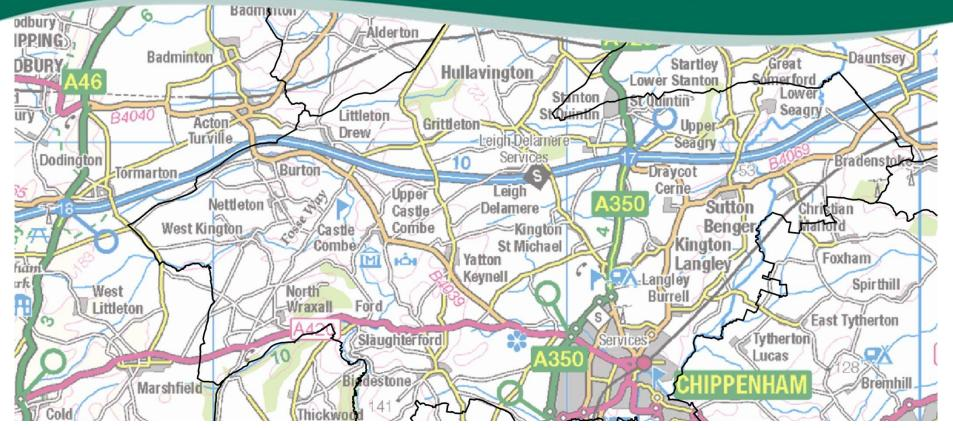
To report on the go using your smartphone. The MyWiltshire app is available to download at both the <u>App Store</u> (for iPhones and iPads) and from <u>Google</u> <u>Play Store</u> $^{\text{TM}}$ (for Android phones).





Wiltshire Council

Where everybody matters



Chippenham - Community Area Transport Group

Martin Rose IEng FIHE MCIHT

Principal Traffic Engineer – Highways & Transport

Wiltshire Council

Background

- Community Area Transport Groups (CATG) formed in 2010 across all 18 Area Boards.
- Meeting held at least four times per year (approx every 3 months)
- CATG's made up of members of the Area Board, representatives from Town & Parish Councils & community representatives. Highway officers from Wiltshire Council provide technical advice and support the group.
- Annual budget of £250k divided between each CATG. Allocation based on geographical size & population within each respective Area Board.

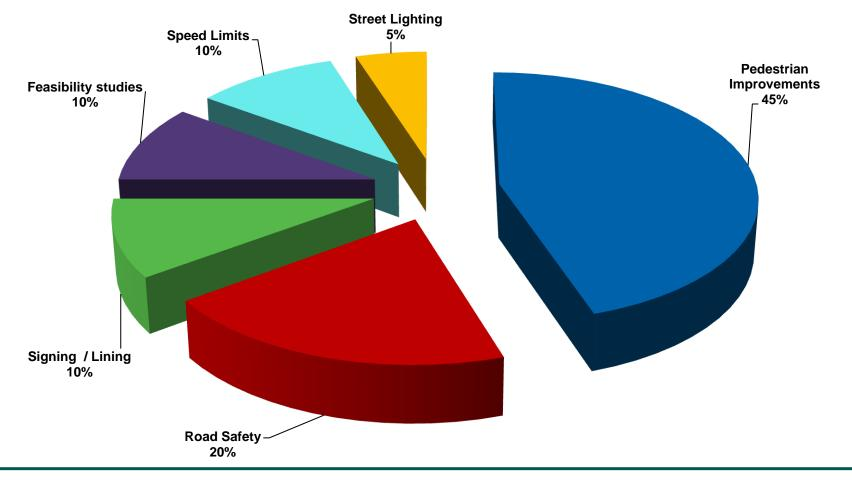


Chippenham CATG

- Chippenham CATG has the largest budget at £18,087. Allocation can be topped up with additional Area Board monies and contributions from town / parish councils.
- Since 2010 the CATG, along with town and parish councils, have funded the implementation of '15' highway schemes at a cost of approx £87k.
- In 2013/14 there is a commitment to fund a further '9' schemes at a cost of approximately £25,000. Some of the proposed schemes include:
 - Langley Road (new footway & crossing)
 - Lowden Hill Tunnel, (Pedestrian & Signing Improvements)
 - Kington St. Michael Road (Footway / Bus stop Improvements)
 - Lowden Tunnel (Shuttle Signals Feasibility Study)

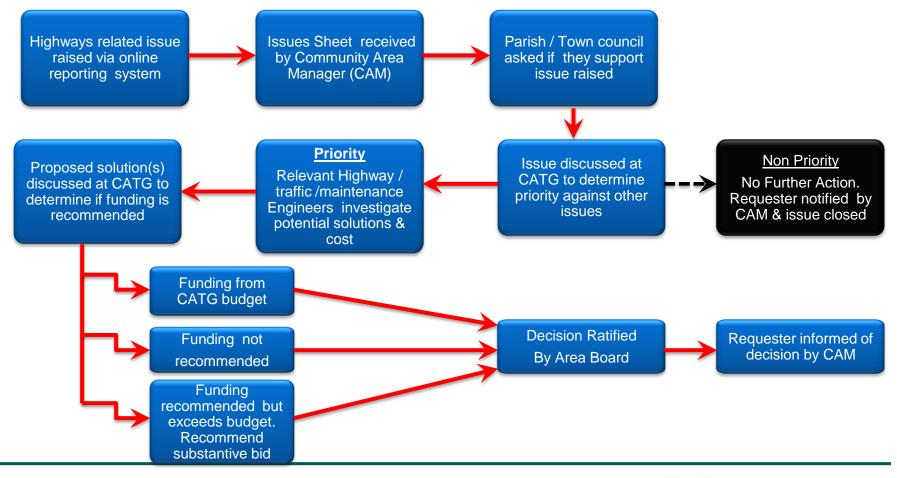


CHIPPENHAM CATG - SPEND BY PROJECT TYPE





How does the CATG manage new requests?







Langley Road - Footway Link & crossing point BEFORE





Langley Road - Footway Link & crossing point AFTER





Where everybody matters

Cllr Philip Whitehead Portfolio Holder Highways Contract





Where everybody matters

THE WILTSHIRE WAY

Why do we treat the highway ?

- We have a Duty to ensure, so far as reasonably practicable, that safe passage along a highway is not endangered by snow or ice (Section 41 (1) (1A) Highways Act 1980 amended by Section 111 of Railways and Transport Act 2003)
- Section 13 of Well Maintained Highways: Code of Practice for Highway Maintenance Management from UK Roads Liaison Group recommends we produce and develop a plan and review it yearly for winter service.



Staffing

- Duty Engineer
- Duty Officer
- Media Officer
- 4 Duty Supervisors
- 24 Drivers





Information from Weather Stations

- Wind Speed
- Wind Direction
- Deep Road Temperature
- Surface Temperature
- Surface Condition
- Salinity of the road surface
- Dew Point
- Forecast Graphs

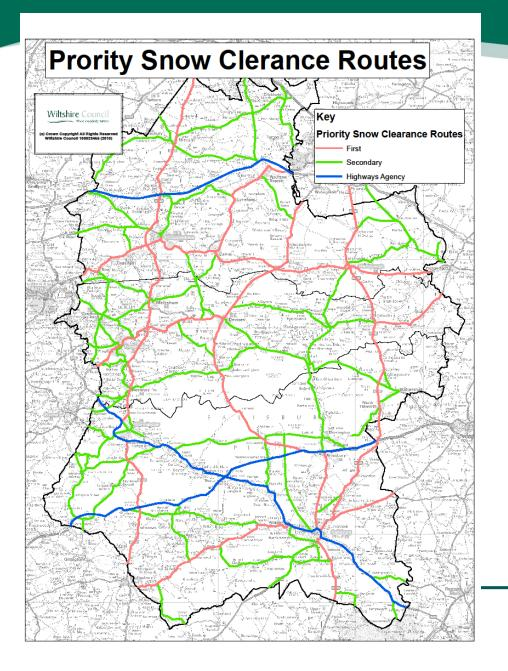




Routes

- 8 Strategic Routes (Minimum Network)
- 24 Primary Routes (2hr Treatment Time)
- 24 Secondary Routes (2hr Treatment Time)
- 40 All Routes (2hr Treatment Time)
- Community Routes
- Footway Routes
- We have cross border agreements where appropriate with our neighbouring Councils.

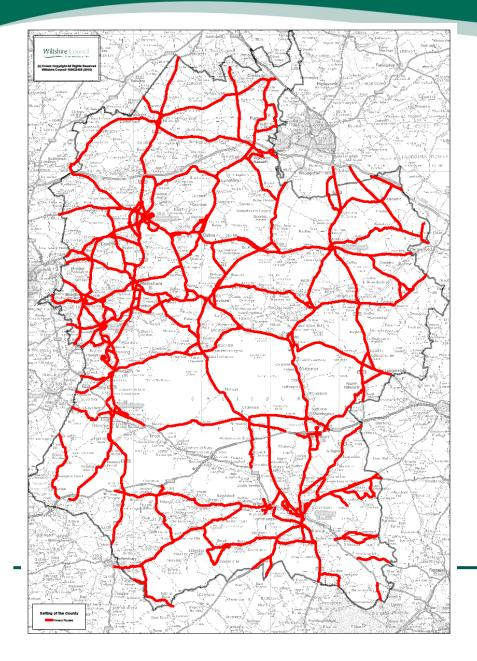




Strategic Routes

- Red = 1^{st} Priority
- Green = 2nd Priority
- Blue = Highways Agency's Responsibility

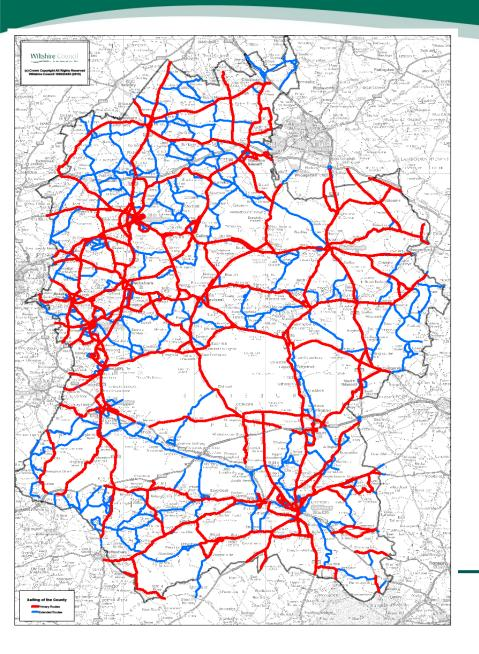




Primary Routes

- •24 Routes
- 1175Kms Treated
- •25% of total network)
- •Using150 tonnes
- •2hr treatment time

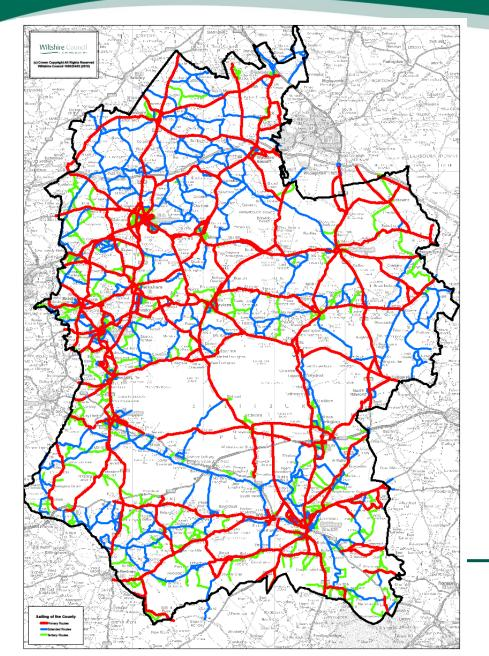




Secondary & All Routes

- •24 Secondary Routes
- •40 All Routes
- •2990 Kms.
- Additional 1815Kms
- •50% of the network
- •Using approx 250 tonnes
- •2hr treatment time





All Routes and Community Routes



Salt – Stock Holding 14000t

- Chipp: 2000t
- RWBSS: 1000t
- SemSS: 4500t
- MarISS: 1500t
- WarSS: 1000t
- HPSS: 1500t
- MereSS: 2000t
- Wilton: 500t





Fleet

- 24 Frontline vehicles
- 40 Vehicles for extended all route salting
- 8 On Standby for breakdowns
- 4x4 Support
- TMC provide support vehicles
- 6 Unimogs and demountable vehicles









Snow Areas

- Geographic size of areas based on Risk
- Staff deployed to nearest depots
- Additional resources





Farmers

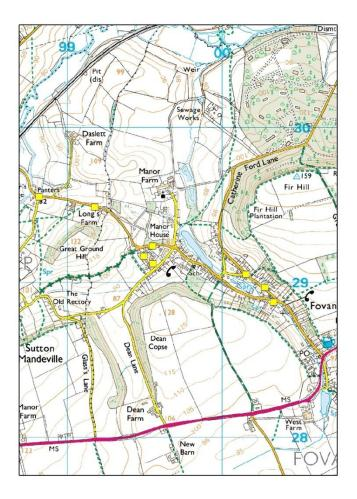


- Approx 130 farmers
- Mostly issued with our equipment
- Procedure to follow and must be authorised to work



Salt Bins

- The council has 1,600 salt bins around the county
- To fill all the bins uses approx 900 tonnes of salt
- Salt Bins are plotted on our Mapping System, and labelled





Local Community and Council working together

- Parishes have 1t bag
- Developing a Snow Warden Scheme
- Parish Plans
- Self help
- Provide spreaders
- Training
- Support
- Manage parish salt bins







Wiltshire Council

Where everybody matters



Thank you, any Questions

Wiltshire Council Where everybody matters

Colerne Parish Snow Plan

By Claire Walker



<u>Scope</u>

- * Background to Snow Plan
- * The Colerne Snow Plan
- * Activation of the Snow Plan
- * Insurance
- * Ways to Success



Background To Snow Plan

- * Colerne is second highest village in Wiltshire County
- * Wiltshire Council funding; LIMITED RESOURCE
- * Colerne used as a Parish Snow Plan pilot study
- * Parish Residential areas 3 satellite areas and Colerne Village
- * Snow Warden concept



Snow Plan

- * Aim coordinated response aimed at keeping access routes into and within Parish and helping vulnerable members of community
- WC Clear (plough and salt) primary routes (A4, A420, c151)
- * 4 local farmers clear Parish Secondary routes
- * Village holds 2 tonnes of salt
- Snow Wardens /Village clear pathways and residential roads using grit bins and salt
- * Use of Western gritter trailer (self help)



<u>Insurance</u>

* Clarification on insurance

- Footway salting : PC 3rd Party Liability Insurance and WC insurance
- Private vehicle: WC investigating
- Farmers doing snow clearing: WC cover



Ways to Success

- More Snow Wardens =smaller areas=more volunteers
- * Training Safety Solutions through WC
- * Snow Wardens plus concept
- * Hold more salt at more locations
- * Communication
- * Celebrate a victory

